SWAP 2024

SWAP Strategic and Tactical Plan

Sam M Ausby

CDM/NCF

4/9/2024





2024 ZNY SWAP Focus Items

- Enhanced communication
- Increase collaboration with partner facilities and stakeholders
- Data driven decisions
- Utilize diverse departure fixes out of NY
- Utilize low altitude escape routes
- Use underutilized airspace and playbooks
- Collaborate with ZNY CWSU for real time weather data
- Increase focus on route closings and reopening

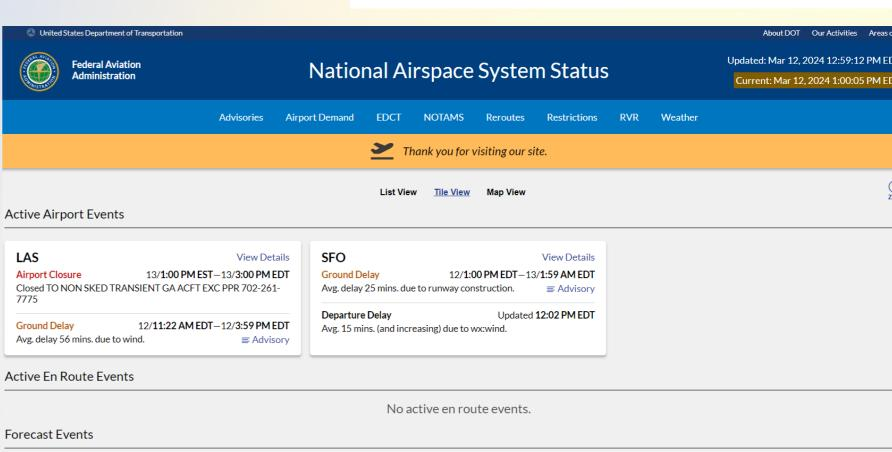




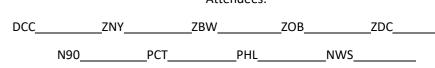
Strategic and Tactical Focus for 2024

Mission: Identify and manage constraints that diminish efficiency and resiliency.

- **Day Prior** Leverage available information
 - Preplanning with CWSU and District facilities (Morning TELCON)
 - Checklist use / Identify constraints and mitigations (out Prior to 1430) EST PT)
 - **OM/STMC/TMUCIC engagement on PT/SPT**
 - Adjust as new information received / situation evolves
- **Day of Event Timeline for action**
 - Participate "Regional Conference" Morning TELCON
 - Identify Non-weather-related constraints
 - Identify changes in strategy, if needed
 - Leverage CWSU forecasting directly to operations
 - Get SWAP Statement out ASAP
 - Continuously evaluate / Communicate CHANGES
 - Protect the most vulnerable times and airports
 - Terminate TMI's as soon as practical.



NE Departure Delay Mitigation TELCON Checklist / SPT Prep Attendees:



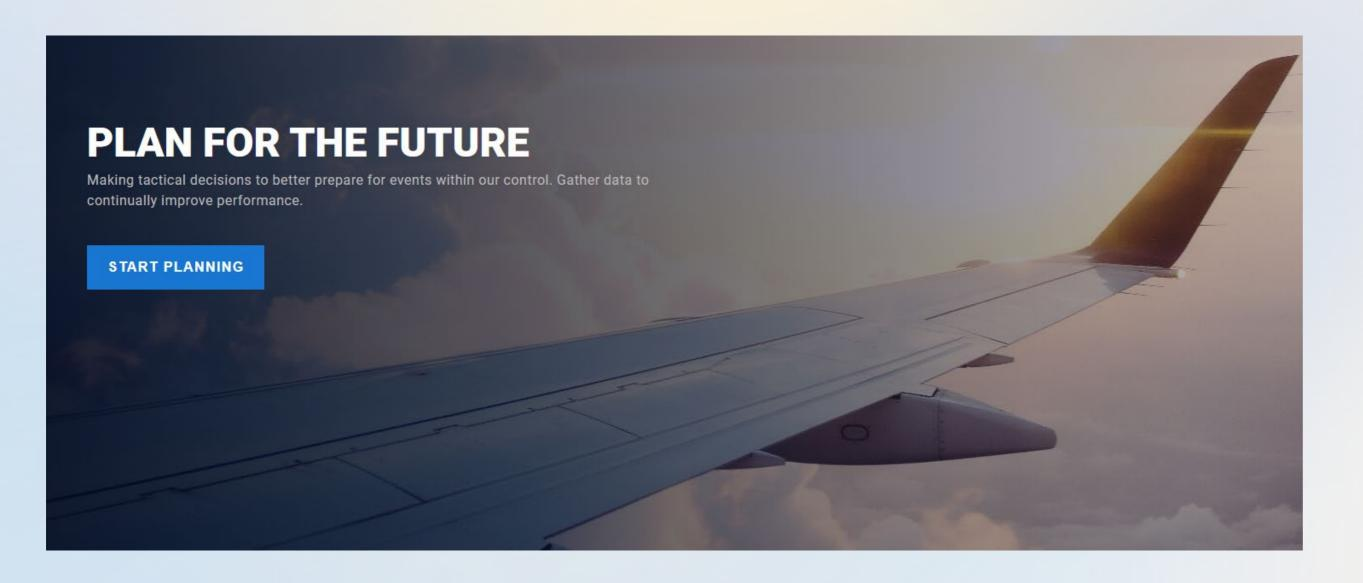
- 1. NWS briefing on forecast and possible impacts
- 2. DCC outlook: Possible low altitude escape route (SERMN, GREKis)
 - a. AFP outlook
 - b. Holding Advisory(s)
 - c. Possible offload routes through ZBW
 - d. Check/verify the availability of CAN Routes
 - e. GDPs/GS currently in place and expected
 - f. Deepwater options
 - g. Discuss triggers for possible TMIs
 - i. Discuss Permeability through ZDC and ZOB, if necessary
 - ii. Staffing
- Check in with ZNY and N90 for possible concerns with Forecast and the outlook for NY Metro airports
 - a. Are SWAP statements issued for ZNY/ ZDC / ZBW
 - b. International SWAP Statements
- 4. PHL Outlook
 - a. Plan for PHLYERS, DQO routes if MXE and PTW are expected to be impacted
 CT Outlook
 a. DCA Throughput
- 5. PCT Outlook
 - b. IAD International Departures
 - c. Possible LIMBO routes or departure routes

No planned terminal and en route events



Planning- PERTI Call (Day Prior)

- Cover playbooks (full/partial) to be used.
 - Advisories for next day may/should be considered/implemented at this time.
- Advise operators prioritize weather routes expediting re-routes through dispatch.
 - Plan (fuel) for weather related routing.



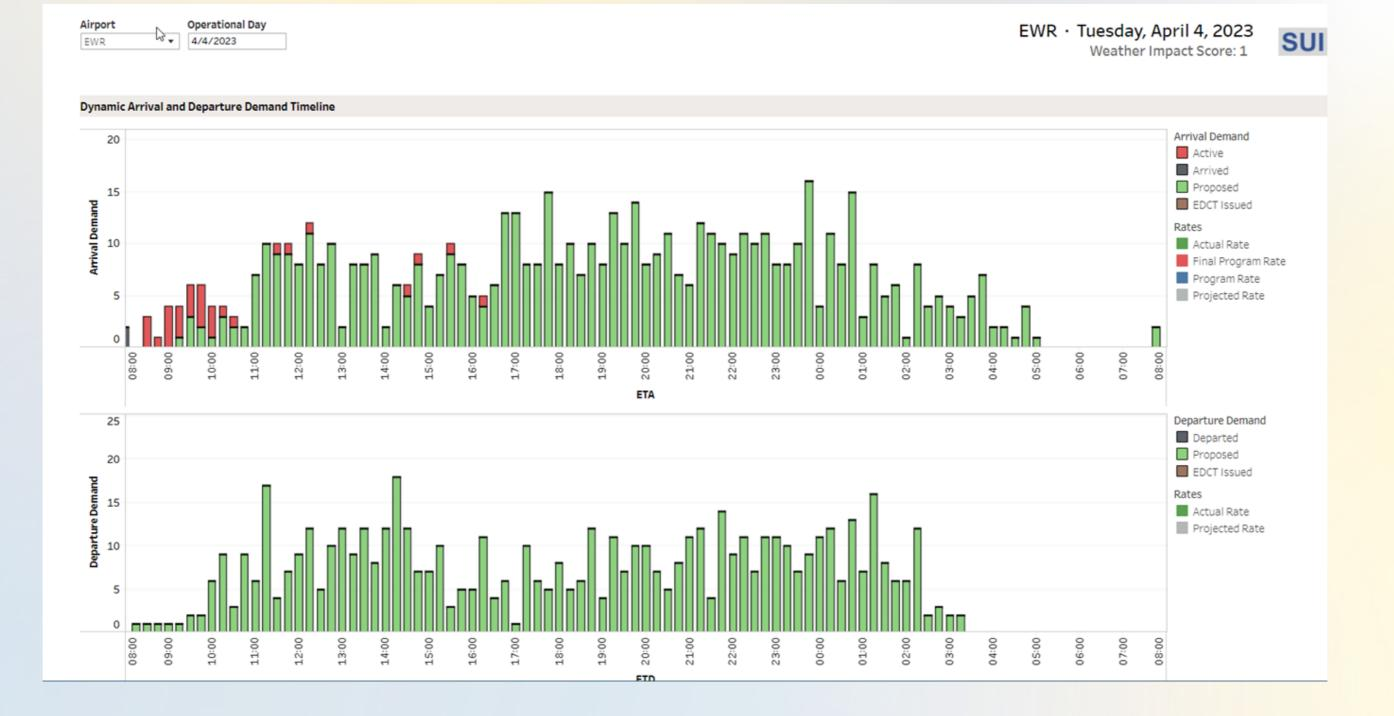




Strategic and Tactical Focus for 2024

- **After event Recovery**
 - Implementing Diversion Recovery
 - Goal diverted flights given priority / no undue delays
 - **TENY Recovery Webinar (internal)**

 - Recovery call to stakeholders as needed.



Implemented as needed during SWAP when weather clearance is predicted.





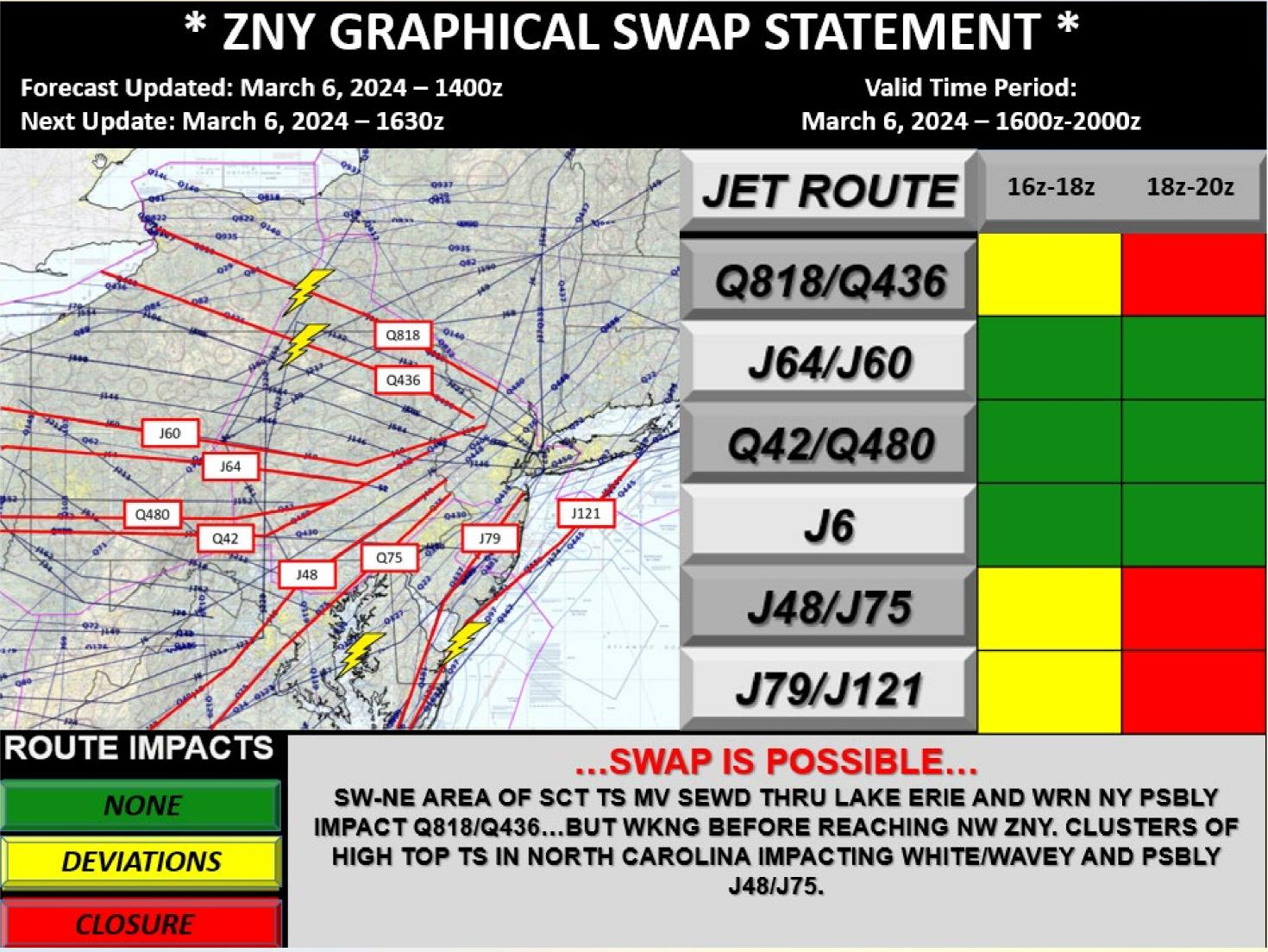
CWSU UPDATES / CHANGES 2024 NY TRACON Weather - Strategic Planning Aid (SPA)

VISUAL 0730 PM SWAP STATEMENT WX WEBSITE UPDATES RECOVERY BRIEF

Forecast Updated: March 6, 2024 – 1400z Next Update: March 6, 2024 – 1630z

https://www.weather.gov/zny/n90

Valid Time Period:





CWSU UPDATES/CHANGES 2024

CWSU SWAP STATEMENT ISSUED FOR Morning and Afternoon

- Updates WX
- Provides current CWSU forecast via Weblink



NY AIR ROUTE TRAFFIC **CONTROL CENTER** -SWAP STATEMENT



MORNING TO BE ISSUED BY 14Z

WEDNESDAY, FEBRUARY 28, 2024

....SWAP IS PROBABLE...

ANYTIME AFT 15Z FOR EMBDD TS FM NRN ZNY SWD INTO ZOB/ZDC IMPACTS PSBL ON Q818 THRU J6...IMPACTS TO J48/J75 PSBL LATER. SHRA/RA MOV EAST OF NYC TERMINALS AROUND 03Z-05Z.

ADDT'L INFO: OFFSHORE (Y493/Y494/Y485/Y488): IMPACTS POSSIBLE AFT 00Z. DITCH: IMPACTS POSSIBLE. GREKI/EAST GATES: OCNL IMPACTS POSSIBLE.

SWAP STATEMENT AVAILABLE AT: www.weather.gov/zny/zny_swap





NY AIR ROUTE TRAFFIC **CONTROL CENTER** -SWAP STATEMENT



AFTERNOON TO BE ISSUED BY 18Z

WEDNESDAY, FEBRUARY 28, 2024

....SWAP IS PROBABLE...

ZNY IS CURRENTLY IN SWAP FOR EMBDD TS FM NRN ZNY SWD INTO ZOB/ZDC WITH IMPACTS ON Q818 THRU J6. IMPACTS TO J48/J75 PSBL AFTER 23Z, SHRA/RA MOV EAST OF NYC TERMINALS AROUND 03Z-05Z.

ADDT'L INFO:

OFFSHORE (Y493/Y494/Y485/Y488): IMPACTS POSSIBLE AFT 00Z. DITCH: IMPACTS POSSIBLE. GREKI/EAST GATES: OCNL IMPACTS POSSIBLE.

SWAP OUTLOOK FOR TOMORROW MORNING: SWAP IS NOT EXPECTED.

SWAP STATEMENT AVAILABLE AT: www.weather.gov/zny/zny_swap







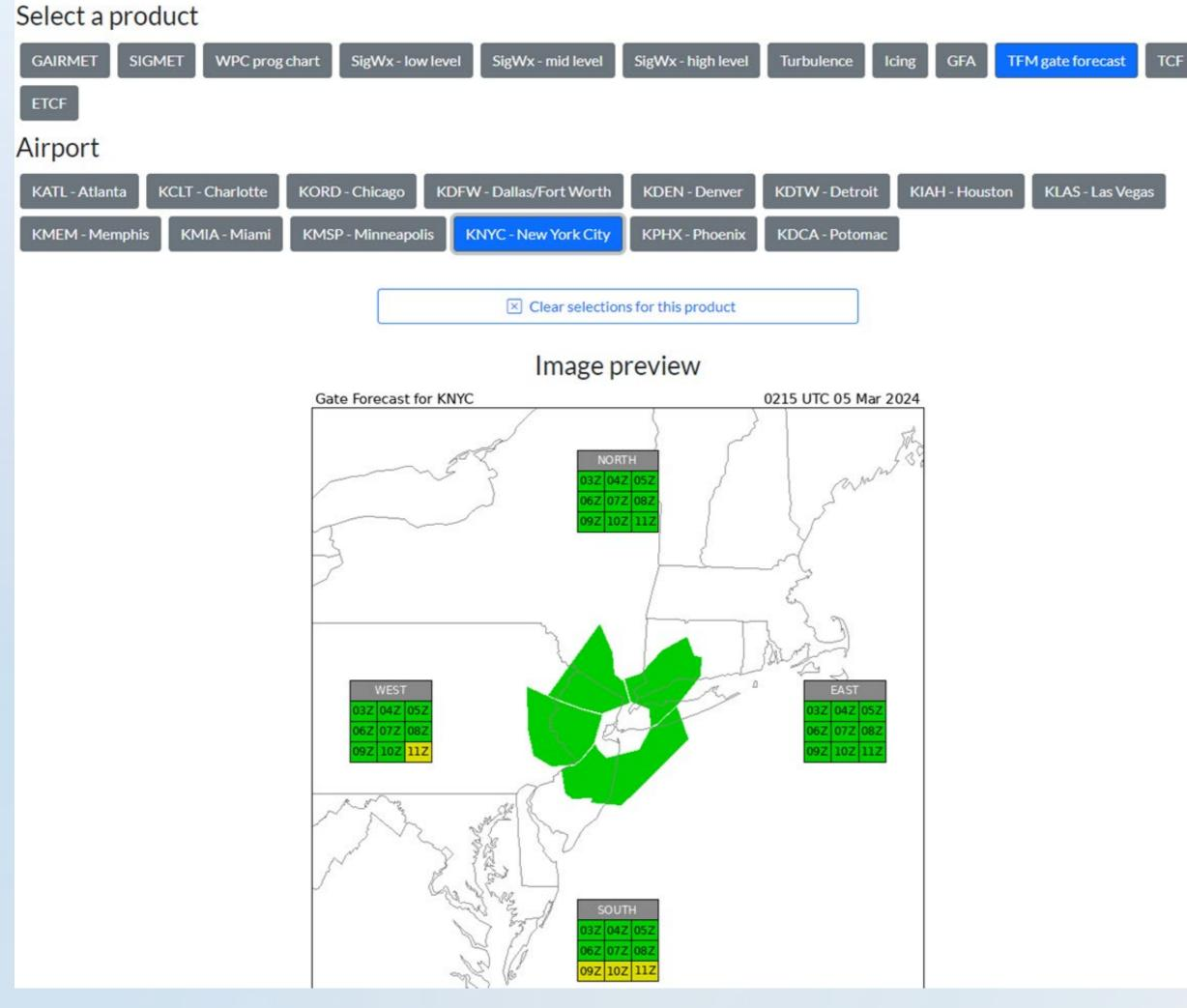


CWSU UPDATES/CHANGES 2024

Decision Support Imagery

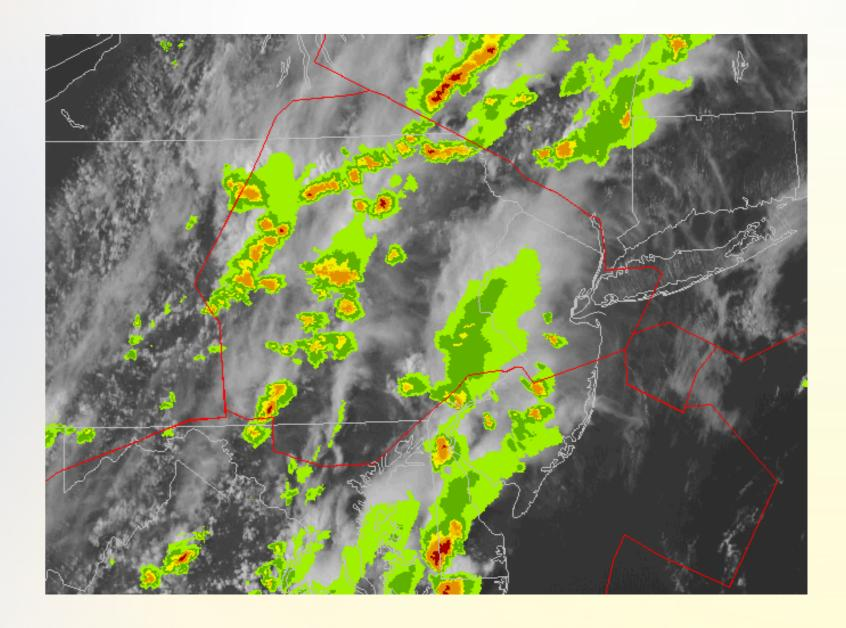
Use this page to find the URLs for static imagery.

This page was designed for Center Weather Service Unit meteorologists who build information packages on desktop computers. To view an interactive display that has been optimized for mobile devices, click here.





Utilizing traditional tools such as gate forecast

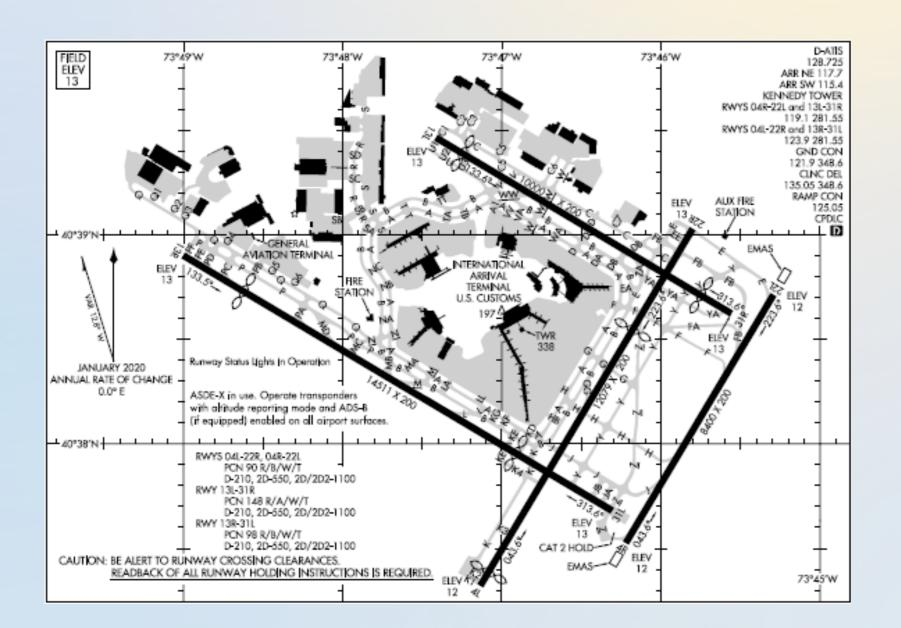






Surface Prioritization

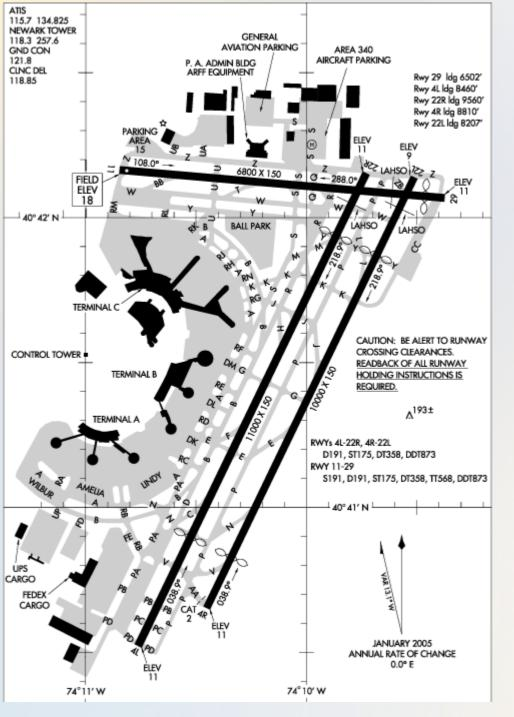
- Identify airports with additional risks and recovery challenges.
 - Existing surface constraints, construction and international departures.

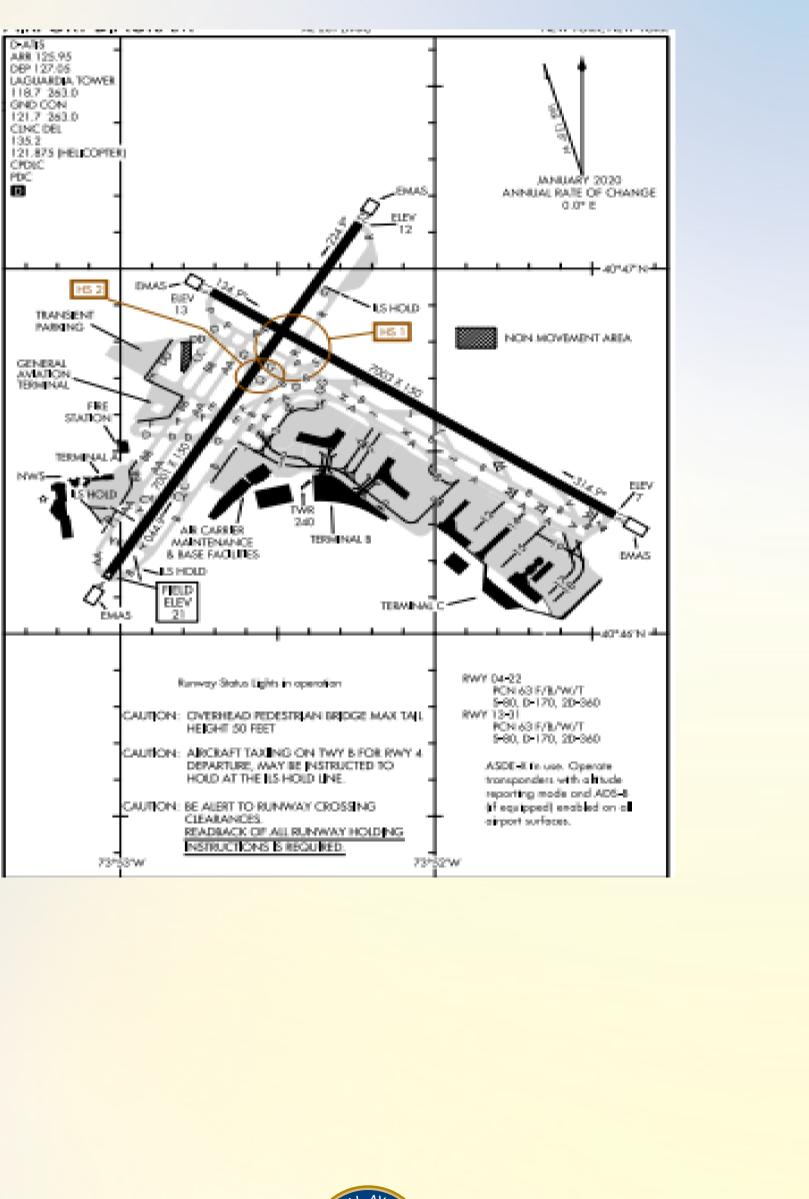


UPS CARGO

FEDEX '

CARGO





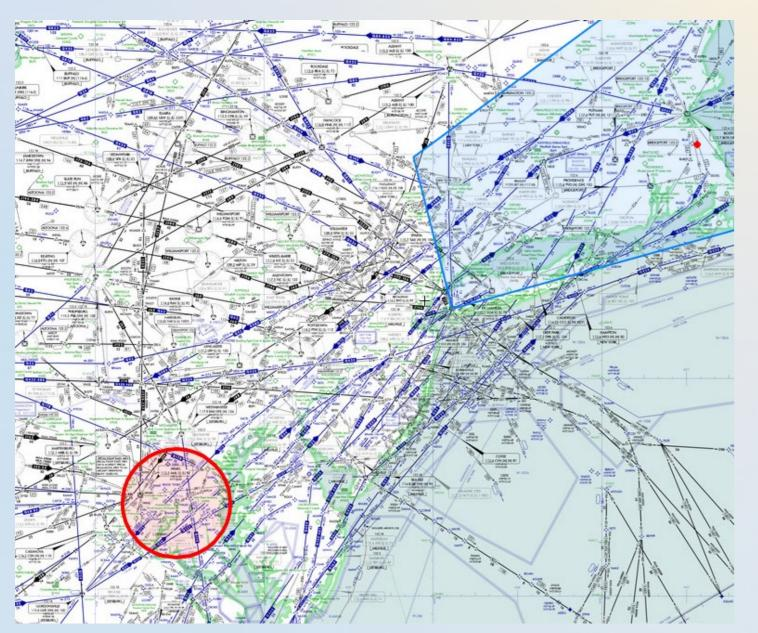


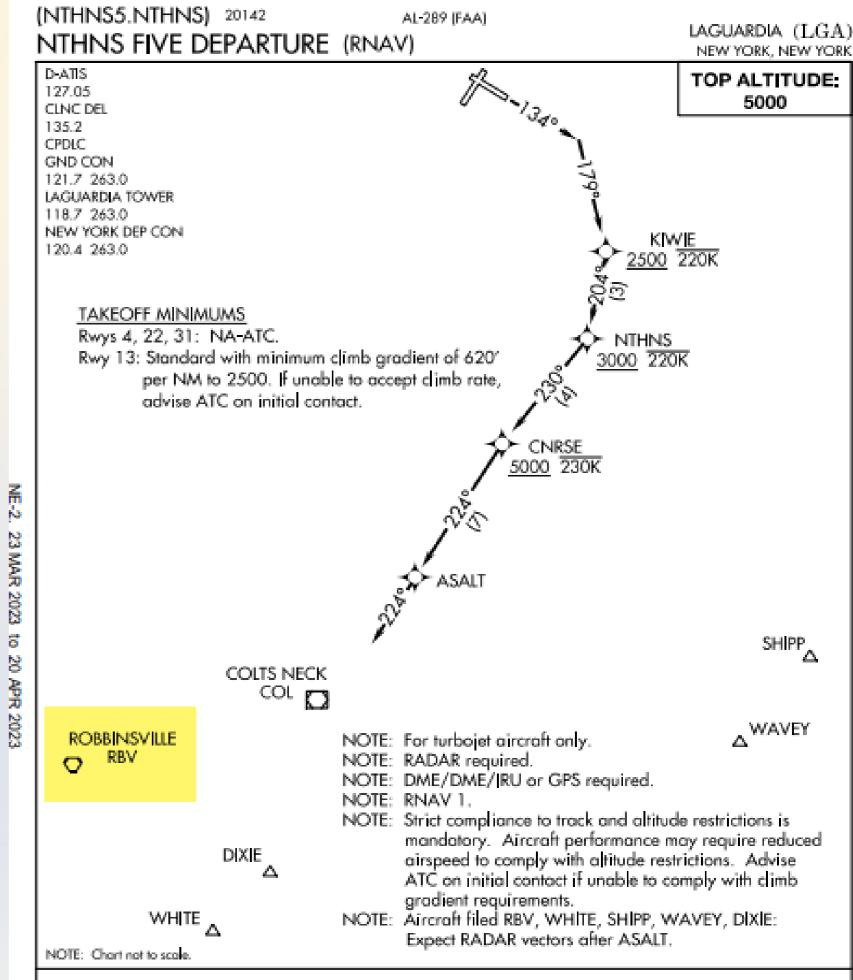
Fix Balance / Gate Swaps

Short periods as conditions allow

- WAVEY Shuffle
- Reduce WHITE
- Reduce WAVEY / RBV
- Utilize North gates to go WEST

Coordinate thru ATCSCC





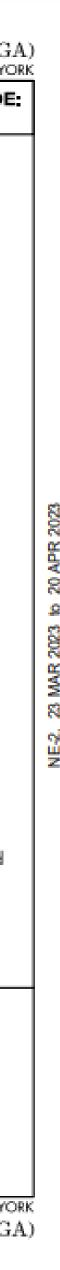
DEPARTURE ROUTE DESCRIPTION

<u>TAKEOFF RUNWAY 13</u>; Climb on heading 134° to intercept course 179° to cross KIWIE at or above 2500 and at or below 220K, then on track 204° to cross NTHNS at or above 3000 and at or below 220K, then on track 230° to CNRSE at or above 5000 and at or below 230K, then on depicted route to ASALT, then on track 224° for RADAR vector on course. Maintain 5000 or as assigned by ATC. Expect clearance to filed altitude/flight level 10 minutes after departure.

NTHNS FIVE DEPARTURE (RNAV) (NTHNS5.NTHNS) 21MAY20

V

NEW YORK, NEW YORK LAGUARDIA (LGA)



COMMON SUMMER PLAYBOOK "PLAYS" FOR N90/PHL

- TRANSCON (CAN) ROUTES- EAST/WEST & WEST/EAST
- Regional Routes
- GREKI Escape Routes
- SERMN Escape Routes
- PHLYER Escape routes
- Duct Routes
- CAP / Tunneling

Additional Playbooks/Plays can be found in the Area Guidebooks or at http://www.atcscc.faa.gov/PLAYBOOK/pbindex.html

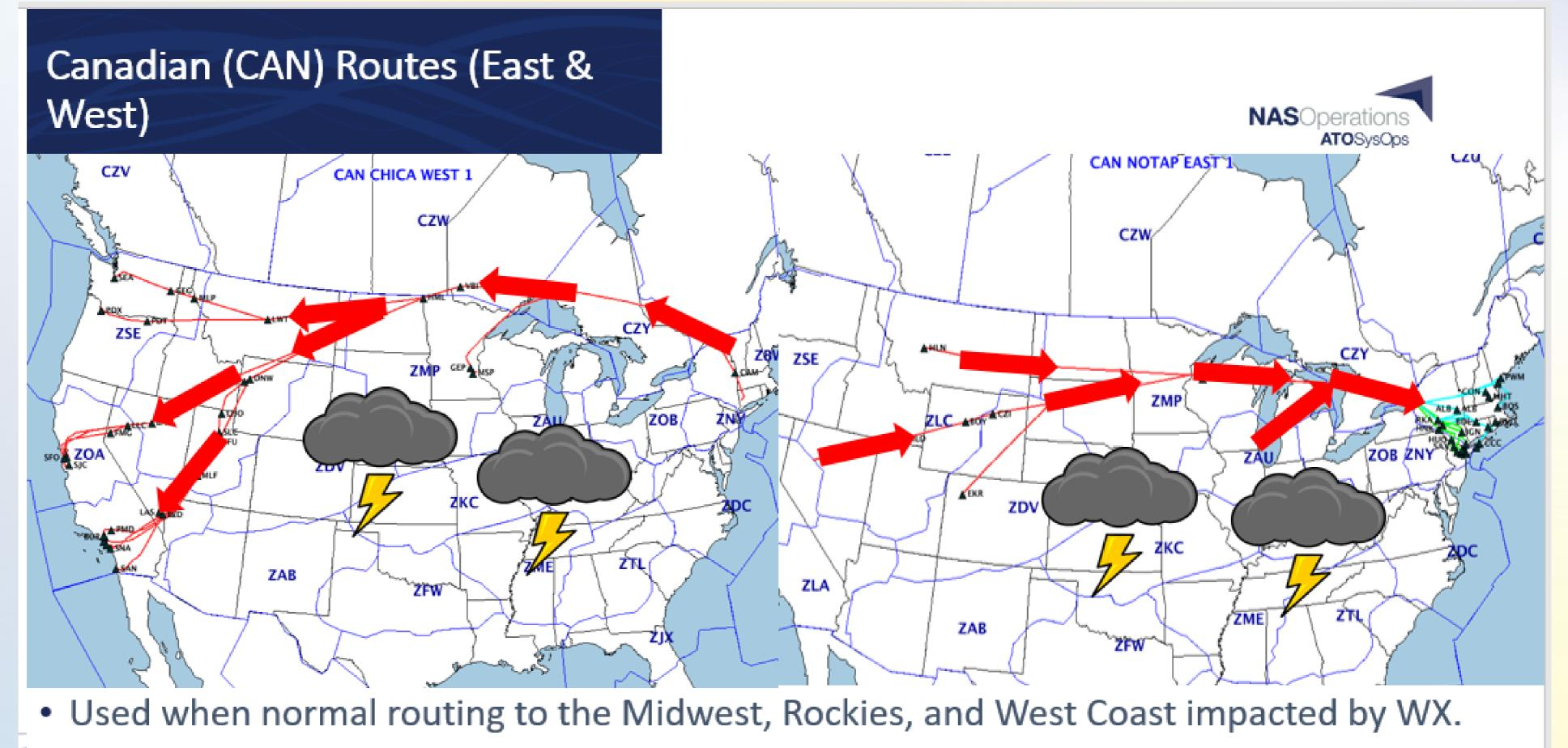
Air Traffic Control System Command Center



National Severe Weather Playbook



CAN Route availability decrease



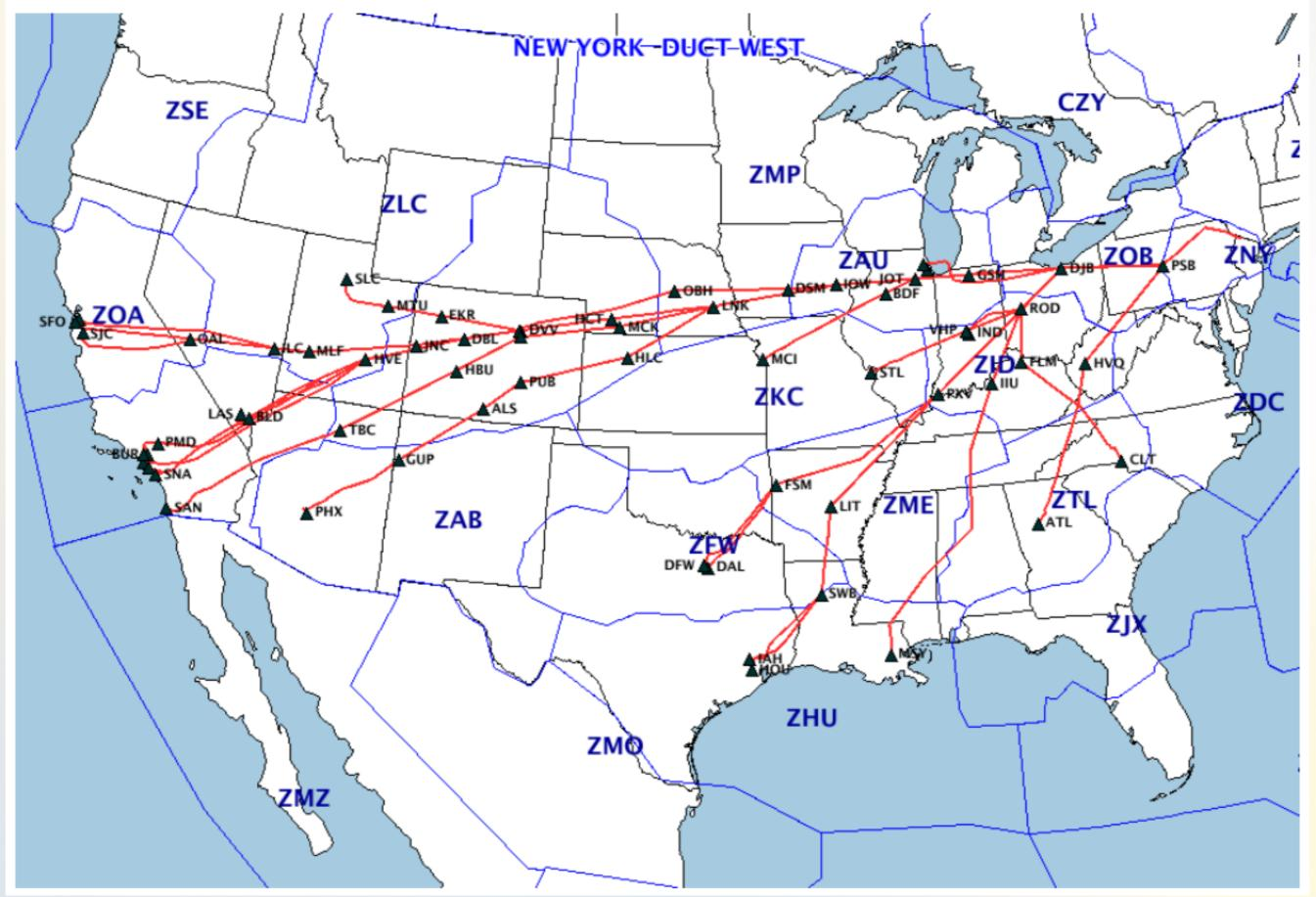
• Flow Rerouted through Areas A, B, and E





Underutilized Routes

GRAPHIC: NEW YORK DUCT WEST

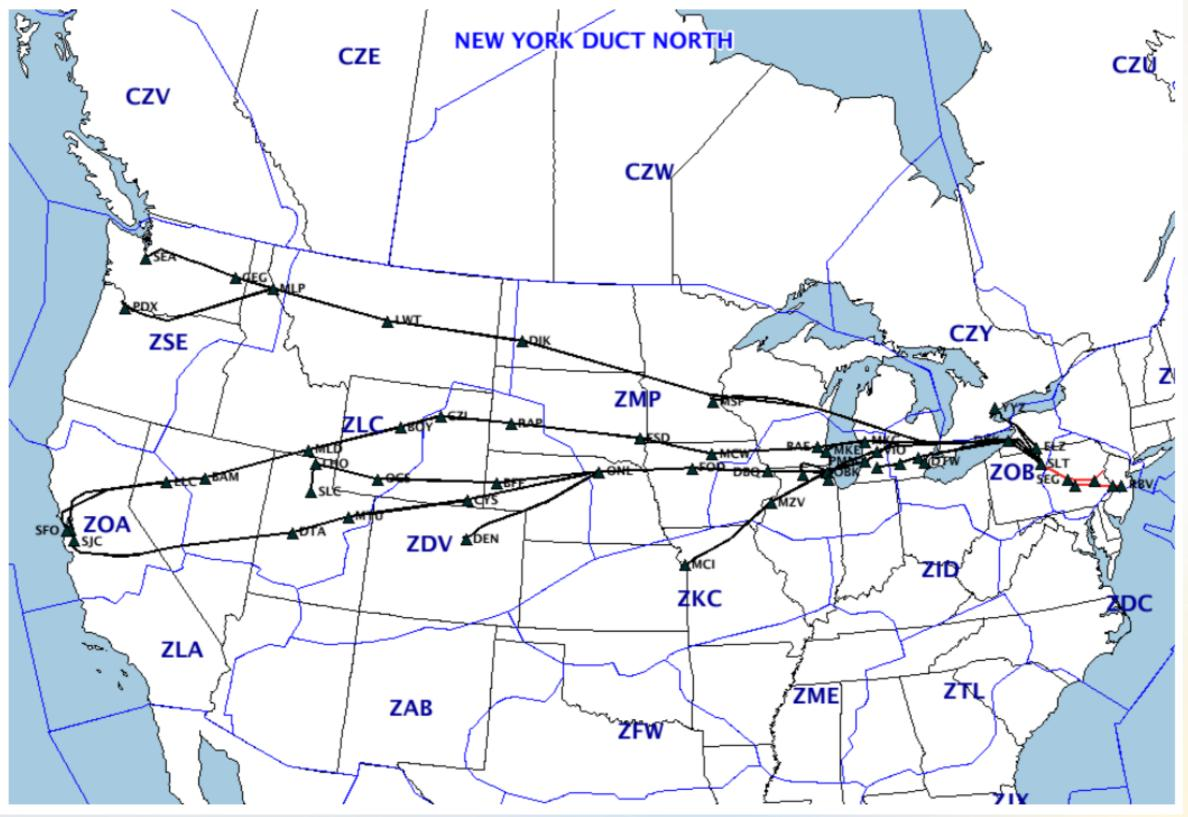


SPECIAL NOTE: DCC INTERNAL: THIS PLAYBOOK ROUTE IS PUBLISHED AS FYI TO PREPARE THE CUSTOMER FOR ROUTE PLANNING AND TO PREPARE FIRST TIER FACILITIES IN THE USE OF THIS ROUTE. ZNY WILL MANAGE ROUTE USAGE DURING SWAP. ZNY/N90 INTERNAL: DUCT WEST TRAFFIC IS REROUTED VIA NEION AND STAYS BELOW COATE AND GAYEL FLOWS BY USING RALT FL220. THE TOWERS WILL ONLY SEE FL220 AS RALT.





Underutilized Routes



SPECIAL NOTE: DCC INTERNAL: THIS PLAYBOOK ROUTE IS PUBLISHED AS FYI TO PREPARE THE CUSTOMER FOR ROUTE PLANNING AND TO PREPARE THE FIRST TIER FACILITIES IN THE USE OF THIS ROUTE. ZNY WILL MANANGE USE OF THE ROUTES DURING SWAP. ZNY/N90 INTERNAL: DUCT NORTH TRAFFIC IS REROUTED VIA ELIOT AND STAYS BELOW NEWEL AND ZIMMZ FLOW BY USING RALT 160. THE OPERATORS EXPECT FL220 WITHIN ZNY. THE TOWERS WILL ONLY SEE 160 AS RALT.

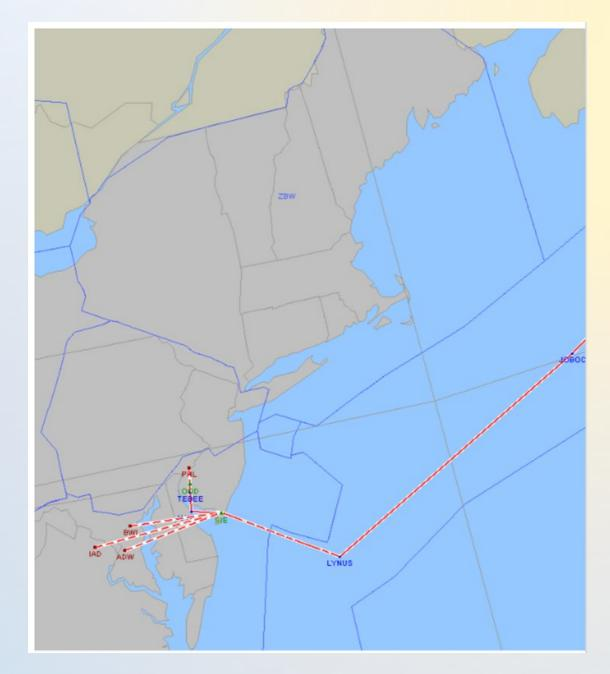
GRAPHIC: NEW YORK DUCT NORTH





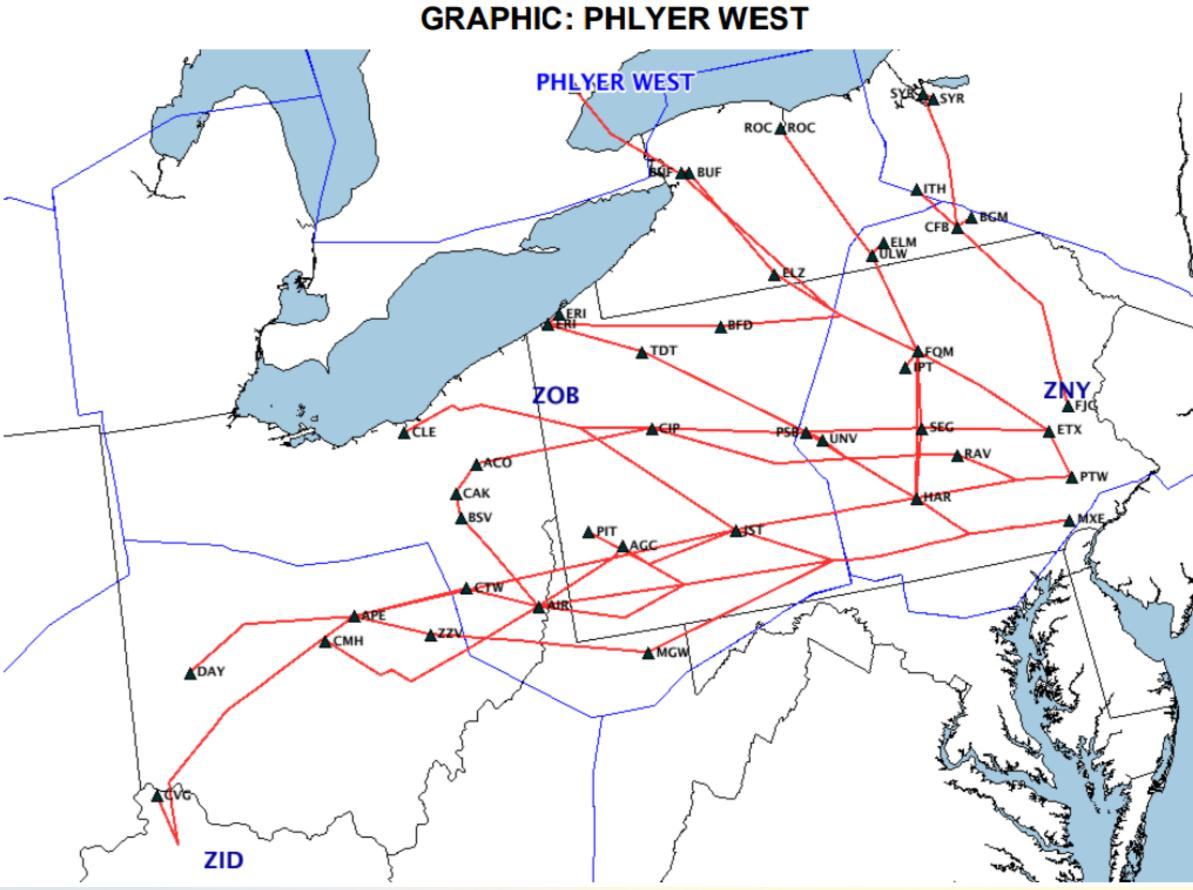
ESCAPE ROUTES

PHL ZEU Escape Playbook published March 21, 2024



ROUTE

Origin	Filters	Route	Destination Remarks
KPHL		OOD TEBEE HAYDO SIE B24 LYNUS JOBOC NOVOK CARAC	ZEU
KIAD KEWI KADW		SIE B24 LYNUS JOBOC NOVOK CARAC	ZEU







NY Low Altitude Options

Routes

DESTINATION	ROUTING	ALTITUDE
SYR	HAAYS.V252.CFB.V29.SYRKSYR	10000/CAP FL220 WHEN ABLE
BUF	HAAYS.V252.CFBKBUF	10000/CAP FL220 WHEN ABLE
CYYZ	HAAYS.V252.CFBWOZEELINNGCYYZ	10000/CAP FL220 WHEN ABLE
ROC	HAAYS.V252.GIBBEKROC	10000/CAP FL220 WHEN ABLE
PIT	HAAYS.V252.RAGER.T216.LAAYK.T218.SFKSLT.HAYNE7.KPIT	10000/CAP FL220 WHEN ABLE
CLE	HAAYS.V252.RAGER.T216.LAAYK.T218.SFKTHOME.TRYBE4.KCLE	10000/CAP FL220 WHEN ABLE









Route Closures and Openings

- Reduce re-routes based on input from meteorologist.
- Limit effect of increasing MIT before route closes
- Project fix openings based on forecast weather by ZNY/ZDC/ZBW meteorologist
 - If weather is forecast to clear a route before the arrival time of the aircraft utilize the route.
- Use airborne inventory to re-open routes when practical.
- Consider proximity and flexibility when choosing candidates for reroutes.



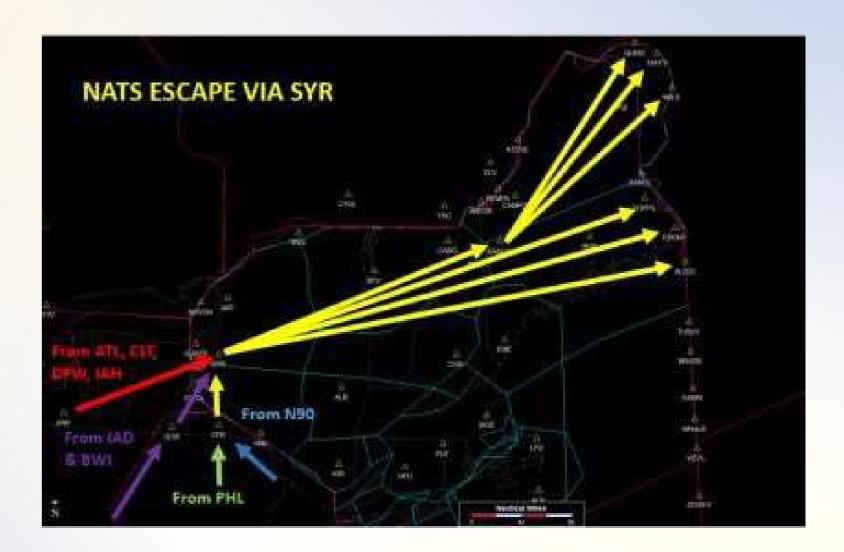


International Traffic Increases Summer 2024

2023 saw 82% of 2019 demand 2024 projects 92% of 2019 demand



impacts



- International flights are high priority
- Utilize the ZBW NATOT conference to advise of

Utilize the ZBW International SWAP statement



Parking Lot Items

 TWR Route Coordination Implement TWR approved offload routes during peak demand/weather periods...

Collaborate and coordinate with other facilities (ATCSCC, N90, NY area towers) and stakeholders

Discontinue tower reroutes as needed

 CDR Coordination **Reduce communication by allowing more CDR** routes without required coordination

CDM Coded Departure Routes Query Results

Effective 01/25/2024 until 03/21/2024

#	Route Code	Orig	Dest	Dept. Fix	Route String	DEPT ARTCC	ARR ARTCC		Coord Req	Nav Eqp	Associated Play
1	JFKPBI48	KJFK	KPBI	RRV	KJFK RBV Q430 BYRDD J48 MOL FLASK COREX SPA ENEME VUUDU1 KPBI	ZNY	ZMA	ZDC ZJX ZMA ZNY ZTL	Y	2	







Seasonal Events



Copa America – 2024

- Jun 20th Jul 14th
- MetLife Stadium

•	May will be extremely busy with events
Sι	urrounding the holiday weekend.

- May 22-27 Fleet Week
- NY Yankees Flyover May 23
- NY Mets TBD
- May 22-26 Jones Beach Airshow
 - (Angle 7 arrives 22)
- May 25 Flyover Danbury
- May 27 Flyover New Milford, CT
- May 27 Flyover Ridgefield, CT
- May 27 Flyover East Hamdam, Ct
- Sept 23-28
 - Ryder Cup 2025 (Overlaps with UNGA High-Level General Debate will be Tuesday 23)

Macy's 4th of July Fireworks Show





Airshows

May 2024 hide

Date E	Event	Location [map]
25-26 May B	Bethpage Air Show at Jones Beach	Jones Beach State Park, Wantagh, NY

June 2024 hide

Date	Event	Location [map]
14-16 Jun	Greenwood Lake Air Show	Greenwood Lake Airport, West Milford, NJ

July 2024 hide

Date	Event	Location [map]
06-07 Jul	Greater Binghamton Air Show	Greater Binghamton Airport, Johnson City,
13-14 Jul	National Warplane Museum - Geneseo Airshow	Geneseo Airport, Geneseo, NY

August 2024 hide

Date	Event	Location [map]
03-04 Aug	Rochester International Air Show	Greater Rochester Int'l Airport, Rochester, N
10-11 Aug	New York Air Show	Orange County Airport, Montgomery, NY
31 Aug / 01 Sep	Wings Over Batavia Air Show	Genesee County Airport, Batavia, NY

September 2024 hide

Date	Event	Location [map]
31 Aug / 01 Sep	Wings Over Batavia Air Show	Genesee County Airport, Batavia, NY







QUESTIONS



